

- → SECURITY BANKSTOWN EXTN: 6444 OR 1300 737003
- → EMERGENCY SERVICES (0) 000

CAMPUS ACCESS BANKSTOWN (MILPERRA)

CAMPUS ADDRESS

Bullecourt Avenue near Horsley Road, Milperra 2214

ACCESS CROSS STREET

Ian Smith Avenue

GPS COORDINATES

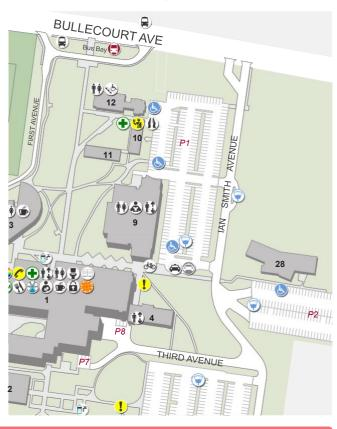
-33.938295, 150.992624

CAMPUS SAFETY AND SECURITY LOCATION

Building 10

LOCAL PHONE NUMBER

(02) 9772 6444



MY LOCATION



- → SECURITY CAMPBELLTOWN EXTN: 3444 OR 1300 7370 03
- → EMERGENCY SERVICES (0)000

CAMPUS ACCESS CAMPBELLTOWN

CAMPUS ADDRESS

Narellan Road, Campbelltown 2560

ACCESS CROSS STREET

Gilchrist Drive / Goldsmith Avenue

GPS COORDINATES

-34.068229, 150.802319

CAMPUS SAFETY AND SECURITY LOCATION

Building 5

LOCAL PHONE NUMBER

(02) 4620 3444



MY LOCATION



- → SECURITY HAWKESBURY EXTN: 1361 OR 1300 737003
- → EMERGENCY SERVICES (0) 000

CAMPUS ACCESS HAWKESBURY

CAMPUS ADDRESS

Bourke Street, Richmond 2753

ACCESS CROSS STREET

College Drive

GPS COORDINATES

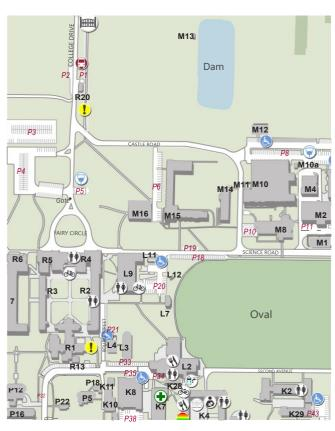
-33.606102, 150.755773

CAMPUS SAFETY AND SECURITY LOCATION

Building J9

LOCAL PHONE NUMBER

(02) 4570 1361



MY LOCATION

IN AN EMERGENCY,

- → SECURITY LIVERPOOL EXTN: 8686 OR 1300 737003
- → EMERGENCY SERVICES (0) 000

CAMPUS ACCESS LIVERPOOL CITY

CAMPUS ADDRESS

100 Macquarie Street, Liverpool 2170

ACCESS CROSS STREET

Corner Elizabeth Street and George Street

GPS COORDINATES

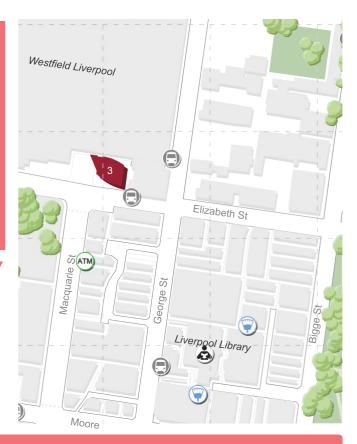
-33.920203, 150.924537

CAMPUS SAFETY AND SECURITY LOCATION

Ground Floor

LOCAL PHONE NUMBER

(02) 9165 8686



MY LOCATION

IN AN EMERGENCY,

- → SECURITY NIRIMBA EXTN: 4001 OR 1300 737003
- → EMERGENCY SERVICES (0) 000

CAMPUS ACCESS NIRIMBA

CAMPUS ADDRESS

Quakers Hill Parkway, Schofields 2762

ACCESS CROSS STREET

Eastern Road

GPS COORDINATES

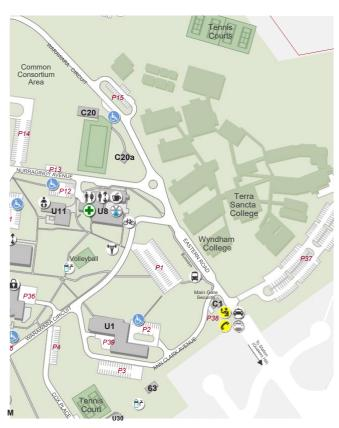
-33.726645, 150.879762

CAMPUS SAFETY AND SECURITY LOCATION

Building C1

LOCAL PHONE NUMBER

(02) 9852 4001



MY LOCATION



- → SECURITY PARRAMATTA STH EXTN: 9169 OR 1300 737003
- → EMERGENCY SERVICES (0) 000

CAMPUS ACCESS PARRAMATTA SOUTH

CAMPUS ADDRESS

Corner Victoria Road and James Ruse Drive, Rydalmere 2116

ACCESS CROSS STREET

Railway Street

GPS COORDINATES

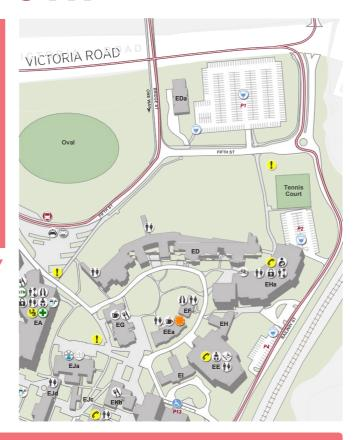
-33.809094, 151.027530

CAMPUS SAFETY AND SECURITY LOCATION

Building EJa

LOCAL PHONE NUMBER

(02) 9685 9169



MY LOCATION



- → SECURITY PARRAMATTA CITY EXTN: 8111 OR 1300 737003
- → EMERGENCY SERVICES (0) 000

CAMPUS ACCESS PARRAMATTA CITY (1PSQ)

CAMPUS ADDRESS

169 Macquarie Street, Parramatta 2150

ACCESS CROSS STREET

Smith Street

GPS COORDINATES

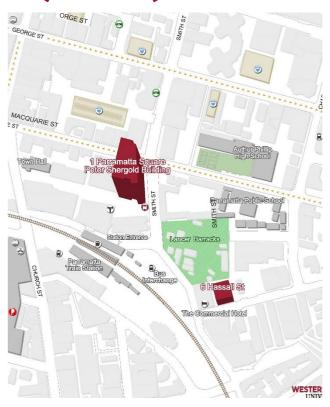
-33.815700, 151.005801

CAMPUS SAFETY AND SECURITY LOCATION

Ground Floor

LOCAL PHONE NUMBER

(02) 9183 81111



MY LOCATION



- → SECURITY PARRAMATTA PEIH EXTN: 9890 OR 1300 737003
- → EMERGENCY SERVICES (0) 000

CAMPUS ACCESS PARRAMATTA CITY (PEIH)

CAMPUS ADDRESS

6 Hassall Street, Parramatta 2150

ACCESS CROSS STREET

Charles Street

GPS COORDINATES

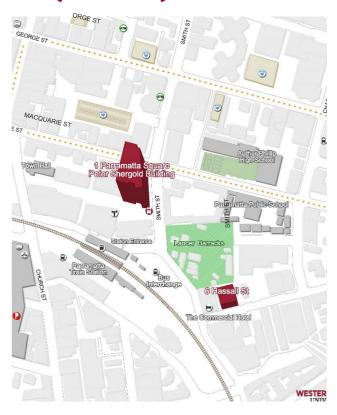
-33.818096, 151.007745

CAMPUS SAFETY AND SECURITY LOCATION

Ground Floor

LOCAL PHONE NUMBER

(02) 9685 9890



MY LOCATION



- **→ SECURITY PENRITH EXTN: 2431 OR 1300 737003**
- → EMERGENCY SERVICES (0) 000

CAMPUS ACCESS PENRITH (KINGSWOOD)

CAMPUS ADDRESS

Second Avenue, Kingswood 2747

ACCESS CROSS STREET

Dunstan Avenue (Gate 1)

GPS COORDINATES

-33.764783, 150.730817

CAMPUS SAFETY AND SECURITY LOCATION

Building J

LOCAL PHONE NUMBER

(02) 4736 0431



MY LOCATION



IN AN EMERGENCY,

- → SECURITY WESTMEAD 0419 631 472 OR 1300 737 003
- → EMERGENCY SERVICES (0) 000

CAMPUS ACCESS WESTMEAD

CAMPUS ADDRESS

160 Hawkesbury Rd, Westmead NSW 2145

ACCESS CROSS STREET

Farm House Road

GPS COORDINATES

-33.807086, 150.987641

CAMPUS SAFETY AND SECURITY LOCATION

Building J

LOCAL PHONE NUMBER

0419 631 472



MY MY PHONE